

PolaRx5 GNSS Reference Receivers

Low-power

Best-in-class measurement

Advanced interference mitigation

"We use the PolaRx5 for enhancing the EarthScope Plate Boundary Observatory, the international standard for geodetic networks."

M. Meghan Miller, Ph.D., President, UNAVCO, Inc. 01/02/2016

Why Septentrio?

High-quality measurements



Feature rich



and network monitoring

The PolaRx5 family of reference receivers track all visible signals generating ultra low-noise measurements. According to independent competitive tests, the PolaRx5 provided the fewest cycle slips while offering the highest number of observations per slip. Quick and easy setup thanks to onboard web server. 40 parallel data records. LOCK+ guarantees robust tracking of rapid signal dynamics during scintillation events or earthquakes. Advanced Interference Mitigation (AIM+) tackles interference using proprietary filtering and keeps you working in difficult radio environments. The PolaRx5 series includes a smart telemetry system for efficient use of data bandwidth. The system checks file fragments at the remote data location so that only missing parts are transferred. This reduces both the time and cost associated with data transfer over a satellite link.



Septentrio receivers have a well-earned reputation in scientific monitoring and time and frequency transfer. They are used by some of the most prestigious institutions around the world in high profile projects so you don't have to take our word for it.

PolaRx: your GNSS reference

		PolaRx <mark>5</mark>	PolaRx <mark>5</mark> e	PolaRx <mark>5</mark> S	PolaRx <mark>5</mark> TR
		Best-in-class for GNSS measurement quality	Rugged receiver with battery	For space weather and scintillation	For time and frequency transfer
		-			
e 	IP rating	IP65	IP68	IP65	IP65
Hardware	Internal battery	No	Yes	No	No
q	Internal clock	TCXO	TCXO	OCXO	TCXO
a	REF IN	Yes	Yes	No	Yes
T	PPS IN	No	No	No	Yes
	External clock synchronisation	Frequency only	Frequency only	No	Frequency and time
	REF OUT	Yes	Yes	Yes	Yes
	PPS OUT	Yes	Yes	Yes	Yes
٩	PPP for Seismic	Yes	Yes	No	No
var	CGGTTS	No	No	No	Yes
ff	ISMR	No	No	Yes	No
Software	IQCorr Output	No	No	Yes	No

High-spec as standard

- Tracking all GNSS L-band frequencies with high-precision, low-noise measurements on GPS, GLONASS, Galileo, BeiDou, NavIC, QZSS and SBAS
- Low and scalable power consumption
- 40 parallel data records (RINEX, BINEX, NMEA, MSM and SBF) with event driven protection against data deletion when disk is full
- A unique storage integrity functionality to improve data archiving
- Best-in-class interference monitoring and mitigation
- Quick and easy setup and configuration via the Web UI, with full control of receiver settings and outputs



CORS reference stations and earth monitoring

Septentrio's origins are deeply rooted in the scientific community having founded as an offshoot of IMEC. Septentrio has worked with the European Space Agency (ESA) since the beginning of the Galileo Space Program; the first ever GNSS receiver able to receive live Galileo signals was built by our team of dedicated engineers. The PolaRx5 and PolaRx5e are the most advanced CORS receivers on the market today.

Low-noise and fewer cycle slips

According to independent tests*, PolaRx5 delivers:

- Highest measurement availability
- Lowest number of cycle slips
- High signal to noise
- Best-in-class measurement quality

Seismic applications

Correction data transmitted by satellite allows cm-precision PPP positioning to record both:

- Real-time high-frequency earthquake vibrations
- > Quasi-stationary tectonic and ice sheet movements

Measurements

Carrier Phase measurement precision	1-1.3 mm
Measurement update rate	100 Hz

Output formats

RINEX BINEX RTCM/ MSM

Data management and monitoring

40 parallel data logging records Smart data archiving FTP server/push, SFTP Web UI COSMOS network monitor



PolaRx5 for CORS and network operations











1000

Dedicated to time and frequency transfer applications, the PolaRx5TR is optimised for quality of code and carrier phase measurements. The PolaRx5TR is fully compliant with recommendation CCTF 4 and 5 (2015) of the Consultative Committee for Time and Frequency.

Key Features

- Ultra-precise time synchronisation for time transfer applications
- > PPS IN internal delay auto-calibration
- CGGTTS V2E compliant
- Tracks all visible signals (GPS, GLONASS, Galileo, BeiDou, NavIC)
- High-precision, low-noise measurements
- Unique interference monitoring and mitigation
- Powerful Web UI and logging tools
- on-board CGGTTS

Measurement precision

Code-carrier bias	0 by design
Inter-frequency code bias	< 10 ns
Inter-system code bias in common car	rier < 2 ns
Code measurements	< 0.5 ns
Phase measurements	< 5 ps
PPS in delay calibration precision	20 ps
Time accuracy	
1 PPS out	5 ns
1 PPS out rise time	< 2 ns

External input

Event

10 Mz reference input 1 PPS-IN 20 ns

By synchronising the individual telescopes in the SKA (SquareKilometre Array) using a PolaRx5TR timing receiver, the entire network can operate similar to a single monolithic telescope with a virtual diameter of thousands of kilometers.

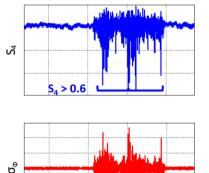
Scintillation

The PolaRx5S is the world's leading ionospheric GNSS receiver providing I&O correlations, phase, code and carrier-to-noise at up to 100 Hz for all GNSS L-band frequencies.

The PolaRx5S outputs an extensive set of GNSS measurements and iono-indices, including I&Q correlation, phase and intensity, up to 100 Hz. Featuring an ultra-low noise oscillator, it enables precise phase scintillation monitoring with a phase noise standard deviation (Phi60) as low as 0.03 rad

Fluctuations in the electron density of the ionosphere can distort the phase and amplitude of GNSS signal producing fluctuations know as scintillations.

lonospheric scintillations are typically characterised by two indices: S_4 and σ_{p} .



Hours

σ₆ > 0.3

Measurement precision

Phase noise bandwidth Phi60 noise floor

1 - 50 Hz (configurable) 0.03 rad

Iono-indices

- S,
- Phi01, Phi03, Phi10, Phi30, Phi60
- Code-Carrier divergence (CCD)
- Scintillation Intensity (SI)
- Phase spectrum slope and strength at 1 Hz (p&T)

TFC

- Corrected for satellite biases
- Calibration tool for receiver+antenna biases
- User-selectable signal combination
- No need for CA-P calibration table

Update

Code, phase, intensity, correlations	100 Hz
lono indices and TEC	60 s

Elevated solar activity has repercussions for the Earth's ionosphere which in turn affects GNSS signals.

Jamming and spoofing

Advanced Interference Mitigation (AIM+)

AIM+ offers built-in protection against intentional and unintentional jamming using a sophisticated system of

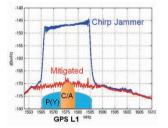
sampling and mitigation mechanisms. The AIM+ system can suppress the widest variety of interferers from simple, continuous narrow-band signals to the more complex, wideband and pulsed transmissions.



Integrated spectrum analyzer in the Web UI

AIM+ in action

The GPS L1 signal contaminated with a chirp-jammer signal both before (**blue**) and after (**red**) activation of the Advanced Interference Mitigation (AIM+).



Spoof resistant

Unlike jamming that simply blocks GNSS signals, spoofers aim to replicate the GNSS signal to take over the receiver. Septentrio receivers have an array of built-in features that detect, flag and mitigate spoofing.

Visualise The spoofed GPS signal from a HackRF SDR in the spectrum plot.

Septentrio receivers are


able to switch to alternative


dual-frequency combinations

when spoofing is detected on

Mitigate

one frequency.





For more detailed info on our GNSS+ technologies, please visit septentrio.com/technology

COSMOS Web monitoring software for GNSS receivers

Cosmos allows for the visualisation of health and status information and the functional management of GNSS receivers. You can filter receivers by online status, quality indicators, uptime, set-up email alerts, user profiles and access level control.

See at a glance in a map or in a list view

- Signal quality
- Uptime
- Temperature
- Voltage
- Marker information

🤤 septentrio	Dashboard About							9 User User 🗸 🗸
					Ŧ	13 FILTERED RECEIVERS	GLASGOW	4 Y +
	Total Online ecceivers Office	25 Online receivers	2 ^{Offline} receivers	O New receivers		Filters Clear all STATUS O Online O Offline		HERLANDS POLAND
Q. Seilrch marke						New		MBOURG CZECHIA Online SŁOVAKIA
status 🗸	Marker - Uptime -	overall qi 🗸				OVERALL QI		I 21h 40m steRx4 CROATIA F
 Online 	SEPT 71 14h10m	IIIII 10/10 4	48°⊂ 12∨	VERTPALE		1 1 1 1 1 1 0 2 4 6 8 10		0.0nonstandard 50° 50' 55.06° 4° 43' 55.64°
 Online 	SEPT 53:1 11:15m	IIIII 10/10 4	42°C 12√	Visit Pagy		UPTIME (DAYS)	SPA PVT	29.907 m ALBANIA SBAS aided PVT GREE No error ALERMO 1111 10/10
 Online 	SEPT 50d 17h 23m	IIIII 10/10 4	45°C 12∨	SUST PAGE		0 81 TEMPERATURE (°C)	RAE MAIN RF POWER	HII 10/10 VALLETTA HII 10/10 HII 10/10 HII 10/10 BENG
 Online 	SEPT 47d 08h 09m	HIII 10/10 5	51°C 12V			-40 80	MOROCCO	2°C

Recommended antennas



VeraPhase 6000

- Lowest phase center variation (PCV) of any antenna (±1 mm)
- Lowest axial ration across all frequencies through all elevations (< 2dB at horizon)
- Highest gain across all GNSS frequencies for any comparable antenna

	VeraPhase 6000	PolaNt Choke Ring		
Current	45 mA	65 mA		
Weight	0.82 kg	5 kg		
Size	Ø = 16.7 cm; h=17.5 cm	Ø = 38 cm; h = 40 cm		



PolaNt Choke Ring B3/E6

- Higher phase center stability
- Powerful out-of-band interference filtering
- Superior multipath rejection

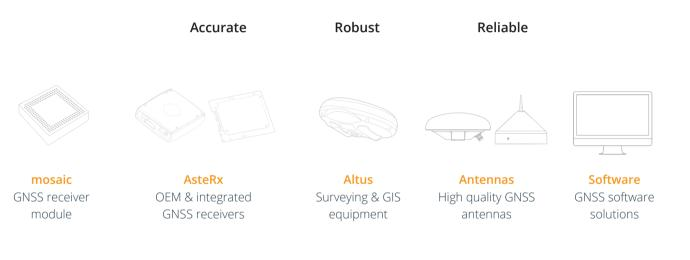
Supported frequencies
L-Band
GPS L1, L2, L5
GLONASS L1, L2, L3
Galileo E1, E5ab, E6
BeiDou B1, B2, B3
NavIC L5
SBASS L1,L5
QZSS L1, L2, L5, L6

About Septentrio

On land, at sea and in the air, Septentrio continues to set the industry benchmark for GNSS positioning solutions. By combining easy-to-use technology with robust hardware, users in the marine, mining, surveying and many more industries trust Septentrio's AsteRx, PolaRx and Altus product lines for centimetre-level RTK position accuracy in the most challenging environments.







EMEA (HQ)

Greenhill Campus Interleuvenlaan 15i 3001 Leuven, Belgium +32 16 30 08 00

Americas

Suite 200 23848 Hawthorne Blvd Torrance, CA 90505, USA +1 310 541 8139

Asia-Pacific

Shanghai, China Yokohama, Japan Seoul, Korea PolaRx Product Line v5. Specifications subject to change without notice. Certain features and specifications may not apply to all models. © 2020 Septentrio

septentrio.com

sales@septentrio.com

